
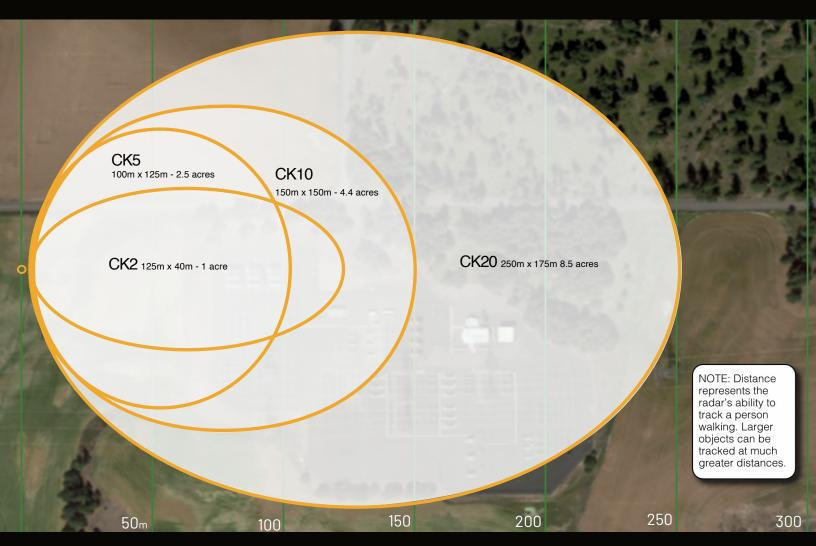
SPOTTER

Resilient Reliable Secure



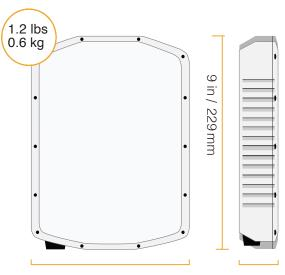
K BAND COMPACT SURVEILLANCE RADARS





Compact Surveillance Radars

DIMENSIONS CK2 CK5 CK10 CK20



6.9 in /	176 mm	1.7 in /	44 mm
----------	--------	----------	-------

	General Specifications			
SCAN RATE		Up to 8 times per second		
	UPDATE RATE	Up to 8 times per second		
	OUTPUT DATA	GPS coordinates, velocity, RCS, range, time angle, heading, accuracy, and duration		
	OUTPUT PROTOCOL (PLATFORM)	JSON, XML, KML, Google Earth, NetworkedIO		
	INTERFACE	Ethernet (Web UI or API)		
	PHYSICAL INTERFACE	Passive PoE through IP67 PQT connector, 10/100 Mbps		
	RUGGED/WATERPROOF	IP67/NEMA 6P compliant		
	SETUP TIME	Less than 10 minutes using Web UI		
	CONNECTOR TYPE	Push Quarter Turn (PQT)		

CK Series Specifications	CK2	CK5	СК10	СК20
DETECTION RANGE	Walker: 5-125m Vehicle: 5-175m	Walker: 5-100m Vehicle: 5-175m	Walker: 5–150m Vehicle: 5 - 200m	Walker: 10-250m Vehicle: 10-400m
COVERAGE AREA	125m x 40m = 1 acres	100m x 125 m = 2.5 acres	150m x 150m = 4.4 acres	250m x 175m = 8.5 acres
EFFECTIVE FIELD OF VIEW	Horizontal: 90 degrees Vertical: 20 degrees			
ANGULAR ACCURACY	±3°	±3°	±3°	±3°
RANGE RESOLUTION	1 meter	1 meter	1 meter	1.5 meter
SIMULTANEOUS TRACKS	10	10	20	20
SYSTEM POWER	5-7 W @ 20-48 VDC Depending on duty cycle	5–7 W @ 20-48 VDC Depending on duty cycle	5–7 W @ 20-48 VDC Depending on duty cycle	5–7 W @ 20-48 VDC Depending on duty cycle
TEMPERATURE RANGE	-40° C to 65° C -40° F to 149° F	-40° C to 65° C -40° F to 149° F	-40° C to 65° C -40° F to 149° F	-40° C to 65° C -40° F to 149° F
FREQUENCY	24.0 to 24.25 GHz FCC & ETSI Unlicensed Band	24.0 to 24.25 GHz FCC & ETSI Unlicensed Band	24.0 to 24.25 GHz FCC & ETSI Unlicensed Band	24.0 to 24.25 GHz FCC & ETSI Unlicensed Band
CE COMPLIANT CE- CLASS B - RED	YES	YES	YES	NO

Protectors of critical infrastructure sites rely on Spotter radars to prevent harm.













